ISSN: 3471-7102, ISBN: 978-9982-70-318-5

Opportimising Use of The Barotse Flood Plain for Socio – Economic Development of Western Province, Zambia

(Conference ID: CFP/703/2018)

Author: Mr. Siyupwa Kabisa
kabisasiyupwa@yahoo.com
Student: BSc Agriculture Sciences,
School of Engineering
Information and Communications University, Zambia

Abstract

The natural environment of the Barotse Flood Plains is characterised by annual floods that occur between December and July with loss of crops due to flooding being a common annual occurrence that results in food insecurity.

The main economic activities on the Barotse flood plains are crop husbandry, livestock rearing and fishing. However, these activities have been conducted at subsistence level for hundreds of years as people have not found the best way of dealing with floods. With the increase in the number of people there is need to look at more sustainable ways of accelerating socio – economic development on the flood plains.

This paper seeks to discuss the possibility of opportimising use of the Barotse Flood Plain for socio – economic development of Western Province, Zambia. The vulnerability and resilience of the people of Barotse land are examined particularly to suggest how best we could improve production and productivity with regards to crop cultivation, livestock farming and fishing as major socio-economic activities that can be easily adapted to this environment.

This study is about the flood plain that stretches from Lukulu in the north to Senanga in the south found on either sides of the might Zambezi River. The actual study area is Limulunga, Mongu, Kalabo and Nalolo districts. The main respondents are civil servants, traditional leaders, civil society and ordinary citizens familiar with the study area.

Today Bulozi is an arena of relative undevelopment vulnerable to climate change, but this study shows that this condition can be changed for the better if the natural environment is manipulated to promote production of diverse crops using irrigation, introduction of aquaculture to increase fish production and introduction of better livestock management practices.

Keywords: Vulnerability, resilience, adaptation, climate change, floodplain

ISSN: 3471-7102, ISBN: 978-9982-70-318-5

1. INTRODUCTION

1.1 Background

The Barotse flood plain stretches from the Zambezi River's confluence with the Kabompo and Lungwebungu Rivers in Lukulu District, to just above Ngonye Falls in Sioma District in the Western Province of Zambia. It is approximately 200 km in length and 70 km at its widest point (Flint, 2008). It includes a system of vast plains dotted with mounds, canals, lagoons and swamps.

The entire area is drained by the Zambezi River and its tributaries. It is flooded from December / January (after the main rainy season) to June / July. The peak of floods is in April and the floods begin receding shortly thereafter in May.

Traditional cattle rearing, subsistence crop husbandry and capture fishing are the main traditional economic activities of this area. However, crop yields are usually low due to annual floods that destroy field crops. The government annually responds to this challenge by distributing relief food to the affected communities as food for work and food for free. However, this relief food is never adequate; and there is need to make the Barotse Flood Plains food secure.

1.2 Statements of the problem

Barotse floodplain is an area that is characterised by high potential for crop farming, livestock farming and fishing (both capture fishing and aquaculture). However, the area also experiences high level of poverty among its inhabitants (Madzudzo, Mulanda, Nagoli, Lunda, & Ratner, 2013).

The Central Statistics Office Living Conditions Monitoring Report of 2016 shows that at provincial level," the percentage of population living in extreme poverty was highest in Western Province (73 percent...)," (CSO, 2016). This is worrying considering that this is an area that is a potential grain basket.

The problem that remains unanswered is why the identified potential of the Barotse flood plain as a grain basket has never been realized after more than 50 years of independence.

1.3. Significance of the Study

This study is an attempt to help have Zambia's desire to be a middle income nation as expressed in the vision 2030 attained (Ministry of Finance 2006). By optimizing use of the Barotse Flood Plain Zambia will be able to attain sustainable development goals goals number 1: "End poverty in all its forms everywhere"; goal number 2: "End hunger, achieve food security and improve nutrition and promote sustainable agriculture," and goal number 13: "Take urgent action to combat climate change and its impact" by the year 2030 (UNDP, 2015; UN 2015).

Furthermore, this study is in line with Zambia's Seventh National Development Plan: 2017 – 2021 which is aimed at "accelerating development efforts towards Vision 2030 without leaving any one behind," (Ministry of National Development Planning 2017, & 2018). This study if taken into consideration will greatly contribute to the attainment of economic diversification and job creation, poverty and vulnerability reduction, reducing development

ISSN: 3471-7102, ISBN: 978-9982-70-318-5

inequalities, enhancing human development and creating a conducive governance environment for a diversified economy (ibid).

1.4.Objectives of the project

The general objective of this study is to identify ways and means of opportimising use of the Barotse Flood Plain for socio – economic development. The three specific objectives are:

- 1. To identify the main environmental and social factors that cause food insecurity on the Barotse Flood Plain;
- 2. To list possible adaptive strategies to the challenge of climate change in order to improve house hold food insecurity on Barotse Flood plains; and
- 3. To assess the role of traditional leaders in the fight against climate change and natural resource management in the Barotse Flood Plain to promote socio – economic development

1.5. Theoretical Framework / Model

This study is guided by the iceberg theory of culture which is used to elucidate the concept of culture to illustrate the fact that there are much bigger aspects of human culture beneath the small visible parts that we see just like the larger invisible part of the iceberg lies below the water surface.

The portion below the surface of the water in the iceberg theory of culture represents the values, beliefs and attitudes of the community that guide its socio – economic development. In this study, this layer includes the traditional environmental knowledge which has enabled the Lozi people to adapt to their environment from precolonial days to date. It is difficult to make sense of the 'visible'

aspects of a culture without understanding the 'invisible', underlying elements from which they originate.

2. METHODOLOGY/RESEARCH DESIGN

2.1 Project Design / Approach

This study is both explanatory and descriptive in nature. According to Bless, Claire and Achola, Paul "the purpose of explanatory research is to gain insight into a situation, phenomenon, community or person. The need for such a study could arise out of lack of basic information on a new area of interest," (Bless, Claire and Achola, Paul, 1990, p41).

On the other hand, "the purpose of descriptive research is to give an accurate account of characteristics of a particular phenomenon, situation, community or person. It also includes the estimates of how frequently some events occur or of the proportion of people within a certain population sharing certain views or acting in a certain manner," (ibid, p42).

This study is qualitative in nature as it is focused on adaptation of human beings to their environment.

"The purpose of qualitative research is more descriptive than predictive. The goal is to understand, in depth, the viewpoint of a research participant. Realizing that all understanding is constructed, different research participants are going to have different interpretations of their own experience and the social systems within which they interact. Moreover, the researcher is

ISSN: 3471-7102, ISBN: 978-9982-70-318-5

going to impose his or her cultural, social, and personal identity on any the interpretation of research experience. For these participants' reasons, the qualitative approach is typically less concerned with aggregate generalizations. Much of qualitative does not claim research to be generalizable. Rather, it claims only to represent the people studied" (Vanderstoep, W. Scott & Johnston, D. Deirdre, 2009).

The research also adopted an enquiry based qualitative approach through structured review of the literature available to obtain secondary data that answer the research questions.

2.2 Sampling procedure

The respondents were non-randomly selected using both convenient and purposive sampling methods. Purposive sampling technique is a nonprobability sampling technique that is used when one needs to study a certain cultural domain with knowledgeable experts within, it is also known as judgemental sampling (Bless, C & Achola, P, 1990; Vanderstoep, W. Scott & Johnston, D. Deirdre, 2009). In this case, the researcher's judgement is based on the judgement of the research subjects. Convenience method was employed to get data from ease to reach respondents. Convenient sampling allows a researcher to select units where he/ she is assured of finding many people e.g. at the market, bus stop, seminar / worshop until the required number of respondents is reached (Bless, C & Achola, P, 1990).

2.3 Target populations and Sample size A total of 100 questionnaires were used to collect data from the members of community,

Non-Governmental Organisations and civil servants. Out of 100 questionnaires 52 respondents provided feedback. Additional information about what community feels about the subject was obtained through focused group discussion with the community in Libonda Ward where the researcher conducted a Climate Risk Assessment. The Climate Risk Assessment validated the information received through questionnaires.

The target respondents were members of the community that are directly affected by floods, the Barotse Royal Establishment who are custodians of Land and customs, Civil Servants whose mandate is to work with the community to bring about social transformation, and Non-Governmental Organizations that operate from the Barotse Flood Plain on a number of interventions aimed at alleviating poverty. The targeted group of respondents was familiar with the climatic and socioeconomic aspects of the Barotse Flood Plains as well as what should be done to bring about socio — economic transformation in this area.

2.4 Instruments of data collection

Data was collected from the respondents using 100 questionnaires out of which 52 were successfully completed by the targeted respondents. Additionally, data from the focused group discussions was captured using a climate risk assessment template.

2.5. Data analysis techniques

Data processing is the process through which facts and figures are collected during research are assigned meaning, communicated to others and retained for future use. It can be defined as a series of actions or operations that converts data

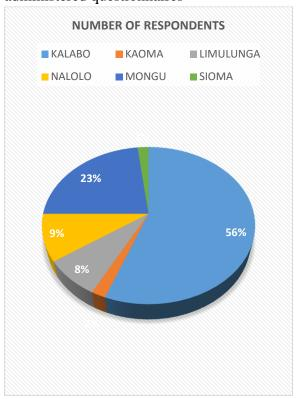
ISSN: 3471-7102, ISBN: 978-9982-70-318-5

into useful information (Vanderstoep, W. Scott & Johnston, D. Deirdre, 2009). For this study the data collected was processed using MS – excel; and the research findings were firstly presented before a panel of academicians at Information and Communications University and published in an international journal as a way of disseminating the research findings.

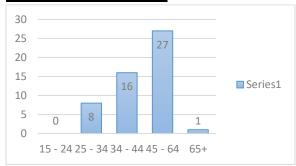
3.0. RESULTS AND DISCUSSION 3.1. RESULTS / RESEARCH FINDINGS

RESPONDENTS' DISTRICTS

52 Respondents from Kalabo, Limulunga, Mongu, Nalolo, Sioma and Kaoma participated in this study by submitting filled in selfadministered questionnaires



RESPONDENTS' AGE

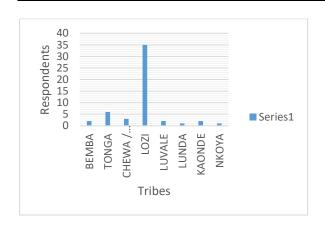


All the respondents are adults aged between 25 and 65 years of age and capable of understanding the economic life of the people that live on the Barotse flood plains.

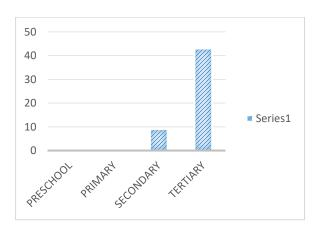
RESPONDENTS' ETHNICITY

It is good that 35 out of 52 or 67.31% of the respondents are Lozi by tribe because this increases chances of dealing with respondents that understand the Lozi traditional land tenure system and socio – economic life much better, having been taught about the traditional aspects of the Lozi from child hood. The involvement of respondents from other ethnic groupings helps to have a balance view of the subject matter as they objectively look at what is obtaining on the ground. 32.62% of the respondents are from other Zambian ethnic groups.

ISSN: 3471-7102, ISBN: 978-9982-70-318-5

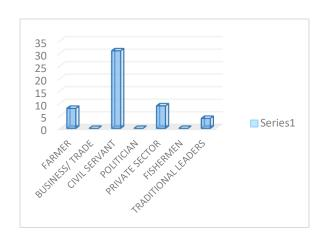


RESPONDENT'S LEVEL OF EDUCATION



The respondents are suitably qualified to intelligibly fill in the questionnaires. Education broadens people's world view. So the information given by the respondents is reliable as 43 (82.69%) of them attained tertiary education and the remaining 9 (17.31%) are secondary school leavers.

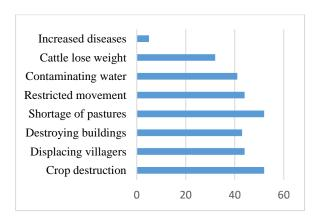
RESPONDENTS' OCCUPATION



57.69% (30) of the respondents were civil servants. These were much easier to reach via email due to financial constraints. These respondents were drawn from Ministry of Agriculture, Ministry of Local Government, Ministry of Fisheries and Livestock; and have been working in these flood prone areas for many years. Their experience helps to provide insight in what should be done to develop the Barotse Flood Plains. The farmers, traditional leaders and the private sector participants who make 42.31% provide views from the community's perspective and help in giving a balanced conclusion.

NEGATIVE EFFECTS OF FLOODING

ISSN: 3471-7102, ISBN: 978-9982-70-318-5

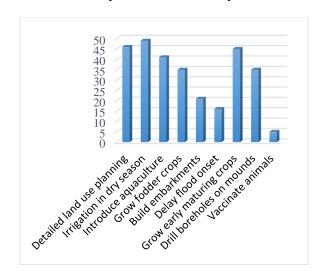


Annual floods negatively impact on community through observed increase diseases for both humans and livestock in the flood period, cattle lose weight due to insufficient pasture, water becomes contaminated due to insanitary conditions on the plains, human movement is restricted, grazing lands become flooded resulting in reduced pastures, infrastructure such as houses are destroyed, people become displaced as their villages become completely flooded and field crops such as maize are destroyed. This trend perpetuates poverty and food insecurity.

WHAT CAN BE DONE TO MITIGATE IMPACT OF FLOODING?

The respondents feel that the impact of floods can be mitigated by developing a detailed climate proofed land use plans to guide implementation of development programmes, projects and activities; use irrigation to grow crops on the flood plains in the dry season; introduce pen fishing (aquaculture) to increase fish production and restock natural waters, grow fodder crops for feeding animals on the plateau when the plain is flooded; build embankments to support cultivation of field crops such as maize, build artificial levees to delay onset of floods so

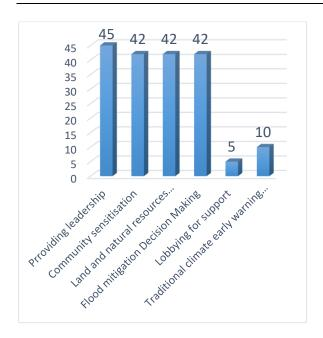
as to allow crops to mature before they are flooded, introduce diverse early maturing crops, drill bore holes on raised ground to provide safe clean water for domestic use and regularly vaccinate animals against diseases. If these measures are implemented levels of poverty and food insecurity will be drastically reduced.



THE ROLE OF TRADITIONAL LEADERS IN MITIGATING THE IMPACT OF FLOODS

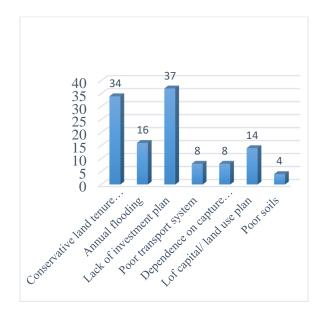
Traditional leaders still play an active role in community mobilisation for participation in priority community projects, community mobilisation projects designed to delay on set of floods, allocation of land for development activities, sensitisation of the community to ensure success of development projects, lobbying government for development projects and providing knowledge about traditional climate early warning systems.

ISSN: 3471-7102, ISBN: 978-9982-70-318-5



WHY IS THE BAROTSE FLOOD PLAIN UNDERDEVELOPED?

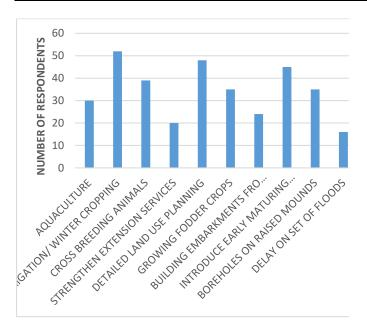
It is believed that the Barotse Flood plains has remained under developed because of the following factors: Traditional Lozi conservative land tenure system, annual flooding, Lack of investment plan, poor transport system, overdependence on capture fishing and absence of a detailed land use plan.



POSSIBLESOCIO-ECONOMICACTIVITIESTHATCANBEIMPLEMENTEDONTHEBAROTSEFLOOD

The respondents felt that the following are possible socio – economic activities that can be successfully implemented on the Barotse Flood Plains; capture fishing, aquaculture (fish farming), winter cropping, irrigation / water harvesting, animal husbandry, cultivation of diverse crops, sand mining, canal clearing and digging, tourism and manufacturing of various products.

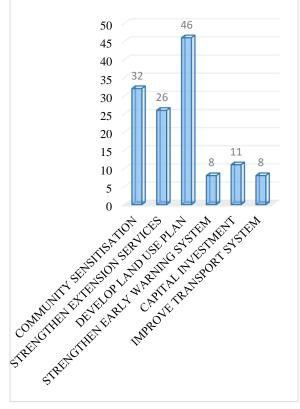
ISSN: 3471-7102, ISBN: 978-9982-70-318-5



What is required to bring about socioeconomic transformation on Barotse Flood Plains?

To bring about socio economic transformation on the Barotse Flood plains the following measures should be implemented:

- a) Community sensitisation on the need to adopt new innovations
- b) Establishing a strong presence of extension services
- c) Developing a climate proofed land use plan
- d) Capital injection for start up projects and
- e) Develop climate resilient transport system



3.2. Discussion

But for the annual floods that occur between December and July, the Barotse Flood Plains would have been one of the richest provinces in Zambia. The fertile alluvium soils of the plains are suitable for cultivation of various crops; the abundance of water and pastures make the Barotse Flood plains suitable for cattle rearing; and the abundance of fish on the Zambezi River and her tributaries, numerous lagoons, ox – bow lakes, ponds, canals and streams make fishing another major economic activity on the Barotse Flood Plains.

Annual floods negatively impact on the community in a number of ways. Firstly, there is an increase in diseases for both humans and

ISSN: 3471-7102, ISBN: 978-9982-70-318-5

livestock in the flood period. Secondly, cattle lose weight due to insufficient pasture on the plateau where the cattle is moved to during the period. Thirdly, water becomes flood contaminated due to insanitary conditions on the plains as the local inhabitants practice open defection and the flood waters are the only source of domestic water available to the community. Fourthly, human movement is restricted as much of the plains become filled with water leaving only some mounds above the water level as habitable islands. Fifthly, infrastructure such as houses are destroyed are destroyed by flood waters. Sixthly, people are forced to move away from their villages when they become completely flooded; and often field crops such as maize are destroyed by floods. This trend perpetuates poverty and food insecurity.

However, these negative impact of floods can be reduced by developing and implementing a detailed land use plan that is climate proofed for socio – economic development. With such a plan in place it is possible to use irrigation to grow crops on the flood plains in the dry season; introduce pen fishing (aquaculture) to increase fish production and restock natural waters; grow fodder crops for feeding animals on the plateau when the plain is flooded; build embankments to support cultivation of field crops such as maize; build artificial levees to delay onset of floods so as to allow crops to mature before they are flooded; introduce diverse early maturing crops; drill bore holes on raised ground to provide safe clean water for domestic use; and regularly vaccinate animals against diseases. Such a plan would greatly reduce levels of poverty and food insecurity on the Barotse Flood Plains.

Traditional leaders still play an active role in community mobilisation for participation in community projects, priority community mobilisation projects designed to delay on set of floods, allocation of land for development activities, sensitisation of the community to ensure success of development projects, lobbying government for development projects and providing knowledge about traditional climate early warning systems. It is difficult for any development initiative to succeed if it is not supported by the traditional leaders who are the custodians of land and natural resources.

It is believed that the Barotse Flood plains has remained under developed because of the traditional Lozi conservative land tenure system, annual flooding, lack of investment plan, poor transport system, overdependence on capture fishing and absence of a detailed land use plan. Of all these, the absence of a climate proofed land use plan is what has resulted in the poverty levels being witnessed today.

There is need to do the following to bring about socio – economic transformation on the Barotse Flood Plains: community sensitisation on the need to adopt new innovations; establishing a strong presence of extension services; developing a climate proofed land use plan to guide implementation of development initiatives in the Barotse Flood Plains; capital injection for start-up projects and developing climate resilient water and land transport systems.

ISSN: 3471-7102, ISBN: 978-9982-70-318-5

CONCLUSION

With reference to the research objectives, we can conclude that

- i. The main environmental and social factors that cause food insecurity and perpetual poverty on the Barotse Flood Plain are floods, dry spells, inadequate land use planning, conservative traditional land tenure system, use of destructive fishing methods, animal diseases in the dry season, inadequate provision of extension service;
- ii. Possible adaptive strategies to the challenge of climate change in order to improve house hold food insecurity on Barotse Flood plains include Capture fishing, aquaculture (fish farming), winter cropping, irrigation / water harvesting, animal husbandry, cultivation of diverse crops, sand mining, canal clearing and digging, tourism and manufacturing of various products can all be successfully implemented on the Barotse Flood Plains.
- iii. For any meaningful development to be achieved all key players should work closely with the traditional leaders. The role of traditional leaders in the fight against climate change and natural resource management in the Barotse Flood Plain to promote socio – economic development include the following community mobilisation participation in priority community community projects, mobilisation projects designed to delay on set of floods, allocation of land development activities, sensitisation of

- the community to ensure success of development projects, lobbying government for development projects and providing knowledge about traditional climate early warning systems.
- iv. Crop cultivation, livestock farming and fishing are still the main drivers of economic development on the Barotse Flood Plains but there is need to strengthen extension services to ensure that the local inhabitants adapt their activities to climate change.

The study has demonstrated the fact that with careful planning, the causes of poverty on the Barotse flood plain can be eradicated to bring about socio — economic transformation. For example, the respondents pointed out that crop farming, fishing and livestock farming can be modernised to improve production and productivity.

As illustrated by the iceberg theory the people of Barotse Flood Plains have over years made achieve socio economic attempts to development by manipulating their environment. This can be seen in establishment of gardens in different parts of their land cultivated at different times of the year to ensure food security. Furthermore, from history we learn that they used create mounds for cultivation of food crops and establishment of human settlements on the plain to ensure that floods could not easily destroy their property.

Learning from history, it is possible to transform the socio economic life of the people of the

ISSN: 3471-7102, ISBN: 978-9982-70-318-5

Barotse Flood Plain in order to attain the sustainable development goals on ending hunger and poverty by 2030. All that is required is for all stake holders – political leaders, traditional leaders, private sector and the local community - to put in place a strategic plan to improve people's livelihood and be committed to implement it.

RECOMMENDATIONS

It will be necessary for the government leaders at Provincial Administration to arrange special meetings for the Barotse Royal Establishment, community representatives, civil society, Provincial Planning Unit, and experts under Ministry of Agriculture and the Ministry of Fisheries and Livestock to produce a strategic plan that will guide the implementation of some of the suggestions.

It will be necessary to improve extension services based on market linkages e.g. ZAMBEEF can train cattle farmers on how to fatten their animals using fodder during the flood period; and other market providers can establish extension service linkages aimed at improving fish and crop production and productivity.

Furthermore, there is need to strengthen research aimed at improving the capacity of the people of Barotse Flood plains to be more agriculturally productive.

Future studies may be carried out on topics such as:

1. Transformation of the Barotse Flood Plains into a grain basket;

- 2. Management of caging fishing in the Barotse Flood Plain pools under village headmen;
- 3. Possibility of establishing of village based agricultural cooperatives on the Barotse Flood Plains; and
- 4. How to improve water and sanitation services on the Barotse Flood Plains.

ACKNOWLEDGMENTS

I am most grateful to all those who have helped directly or indirectly in the production of this research paper .I render my special thanks to the following:

- Dr. Ommedy Mweene my supervisor for the guidance he gave me throughout the research period.
- All ICU lecturers that I interacted with in the course of my studies for their academic support.
- Induna Ngela / Acting Muleta and many Silalo Indunas (Area Chiefs) of Libonda Barotse Royal Establishment for their views on the Socio – Economic Development of their homeland.
- All heads of departments that participated in the study; and all the communities and households where the questionnaires were administered without whom this research would not have been possible

ISSN: 3471-7102, ISBN: 978-9982-70-318-5

REFERENCES

- [1] Alfieri, Lorenzo et.al (2016). Modelling the socio-economic impact of river floods in Europe. Nat. Hazards Earth Syst. Sci., 16, 1401–1411, 2016. Available at www.nat-hazards-earth-syst-sci.net/16/1401/2016/doi:10.5194/nhess-16-1401-2016
- [2] Arab Republic of Egypt. Ministry of Water Resources and Irrigation (2005). *National Water Resources Plan, Egypt: Water for the Future 2017*. Ministry of Water Resources and Irrigation, Planning Sector. Cairo. Egypt.
- [3] Awopetu, R.G; Awopetu, S.O & Awopetu, M.S. (2013). "The Impact of Floods on the Socio economic Status of Residents of Wadata and Gado villa Communities in the Makurdi Metropolitan Area of Benue State, Nigeria," In Disaster Management and Human Health Risk III. WIT Transactions on the Built Environment. Volume 133. WIT Press, www, witpress.com
- [4] Bhattacharya-Mis, Namrata & Lamond, Jessica Lamond (2014). Socio-Economic Complexities Of Flood Memory in Building Resilience: An Overview of Research 4th International Conference on Building Resilience, Building Resilience 2014, 8-10 September2014, Salford Quays, United Kingdom. In Science Direct. Procedia Economics and Finance 18 (2014) 111 119. Available online at www.sciencedirect.com
- [5] Bless, Claire & Achola, Paul (1990). Fundamentals of Social Research Methods. An African perspective. Government Printer. Lusaka. Zambia

- [6] Braden, B. John &Islam, Mursaleena (2003). Bio-economic Development of Floodplains: Farming versus Fishing in Bangladesh. Paper prepared for presentation at the American Agricultural Economics Association meeting, Montreal, Canada, July 27-30, 2003.
- [7] Central Statistical Office (2014). Zambia: 2010 Census of Population and Housing – Western Province Analytical Report. Central Statistacal Office. Lusaka. .zamstats.gov.zm
- [8] Central Statistical Office (2016). 2015 Living

 Conditions Monitoring Report. Central

 Statistacal Office. Lusaka.

 Zambia.zamstats.gov.zm
- [9] Concern World Wide (2016). *Graduating from extreme poverty in Zambia's Western Province:* What have we learnt? June 2016. Available at https://www.concern.net/en/where-we-work
- [10] De Vries, D.H. (2011) Temporal Vulnerability in Hazardscapes: Flood memory-networks and referentiality along the North Carolina Neuse River (USA) [online]. Global Environmental Change. Volume 21. Number 1, pp. 154–164.
- [11] Douben, J.K. (2006). Characteristics of River floods and Flooding: A Global Overview,
- [12] 1985-2003. Journal, 59:59-521.
- [13] Gluckman, M. (1968). *Economy of the Central Barotse Plain*, Rhodes Livingstone Papers, No. 7.
- [14] Livingstone: Manchester University Press.
- [15] Goodman, M. (2002). *The Iceberg Model*. Hopkinton, MA: Innovation Associates Organizational Learning.

ISSN: 3471-7102, ISBN: 978-9982-70-318-5

- [16] Greg, B. 2003. Disasters: Constructing Vulnerability: The Historical, Natural and Social Generation of Flooding in Metropolitan Manila. Journal 27 (3): 224-238).
- [17] Hall, T. Edward (1976). *Beyond Culture*, www,constantforeigner.com
- [18] Hossain, M. N; Uddiu, M. U; Rokanuzzaman, M,; Miah, M.A & Alauddin, M. (2013). "Effects of Flooding on Socio Economic Status of Two Integrated Char Lands of Jamuna River, Bangladesh." In Journal of Environmental Science and Natural Resources. Volume 6. Number 2. pp37 41, 2013.
- [19] Kwari, J.W; Paul, M. K & Luka, B (2015). "The Impact Of Flooding On Socio Economic Development And Agriculture In Northern Nigeria: A Case Study Of 2012 Flooding In Yola And Numan Area Of Adamawa State, Nigeria." In International Journal of Scientific and Engineering Research. Volume 6, Issue 7, July 2015
- [20] Masumbu, G. Mahrt, K (2014). Comparison of Welfare State of Districts in Zambia. Zambia Institute For Policy Analysis And Research. Working Paper Number 17, January, 2014.
- [21] Mei, Y., 2002, "An integrated approach to flood damage mitigation of flood plains", Flood Defence. 2002, Wu et al. (eds) 2002 Science Press, New York Ltd
- [22] Mwape, P. Yande (2009) An Impact Of Floods On The Socio-Economic Livelihoods Of People: A Case Study Of Sikaunzwe Community In Kazungula District Of Zambia: Mini Dissertation Submitted In Partial Fullfilment Of The Requirements For The Master's Degree In

- Disaster Risk Management. University of the Free State. South Africa
- [23] Ministry of Finance and National Planning (2006). Zambia Vision 2030: a prosperous middle income nation by 2030. Ministry of Finance and National Planning. Lusaka. Zambia
- [24] Ministry of National Development Planning (2017). 7 National Development Plan 2017 2021. Ministry of National Development Planning. Lusaka. Zambia
- [25] Ministry of National Development Planning (2018). 7 NDP Implementation Plan .2017 2021. Ministry of National Development Planning. Lusaka. Zambia
- [26] Namafe, M. Charles (2004). Flooding in the Context of the Barotse People of the Upper Zambezi Wetlands. In Southern African Journal of Environmental Education, Vol. 21, 2004.
- [27] Republic Of Rwanda. Ministry Of Disaster Management and Refugee Affairs (2012). Impacts of Floods And Landslides On Socio-Economic Development Profile Case Study: Musanze District. Department Of Research and Public Awareness. Kigali. Rwanda
- [28] Shemdoe, Riziki Silas and Kihila Jacob (2012). Understanding community based adaptation strategies to climate variability in fishing communities of Rufiji River basin in Tanzania. African Journal of History and Culture Vol. 4(2), pp. 17-26, March 2012. Available online at http://www.academicjournals.org/AJHC
- [29] United Nations (2008). Achieving Sustainable Development and Promoting Development Cooperation: Dialogues at the Economic and

ISSN: 3471-7102, ISBN: 978-9982-70-318-5

- Social Council. Department of Economic and Social Affairs. Office for ECOSOC Support and Coordination. United Nations Publications. New York. U.S.A
- [30] United Nations (2015). Transforming our Future: The agenda 2030 for sustainable development. Available at http://sustainabledevelopment.un.org
- [31] UNDP (2015). Sustainable Development goals booklet. Available at http://sustainabledevelopmentgoalsbooklet.un.org
- [32] Vanderstoep, W. Scott & Johnston, D. Deirdre (2009). *Research Methods for Every day*. John Wiley & Sons. San Francisco.
- [33] White, G.F. (1945). Human Adjustment to Floods: A Geographical Approach to the Flood Problem in the United States, University of Chicago, Dept. of Geography research paper No. 29.
- [34] Wilkinson, C. (2011) Socio-ecological resilience: Insights and issues for planning theory. Planning Theory. 11 (2), pp. 148–169.
- [35] Wisner, B., Blaikie, P., Cannon, T. & Davis, I. (2003) *At Risk: natural hazards, people's vulnerability and disasters*. 2nd edition. Routledge
- [36] Yangtze River Flood Control and Management Project. Literature Review for the Development of a Socio-Economic Impacts Assessment Procedure to be applied to the flooding of Qianliang Hu Detention Basin, Hunan Province, China.

- [37] Zambia Vulnerability Assessment Committee (2015). Zambia In Depth Vulnerability and Needs Assessment Report, June 2015. Office of the Vice President. Disaster Management and Mitigation Unit. Lusaka.
- [38] Zhang, Y., 2002, "Improvement of flood risk management in China", Flood Defence 2002, Wu et al. (eds) © 2002 Science Press, New York Ltd.
- [39] Zurich: Risk Nexus, (2014). *Central European floods 2013: a retrospective*, available at: http://www.zurich. com/_/media/dbe/corporate/docs/whitepapers/r isk-nexus-may-2014-central-european-floods-2013.pdf